Lithostratigraphy and Microbiostratigraphy of the Ruteh Formation in Northwest of Khur, Central Alborz, Iran

M. Mahdavi^{1,*} and S.H. Vaziri²

¹ Research Institute for Earth Sciences, Geological Survey of Iran, Tehran, Islamic Republic of Iran

² Department of Geology, Faculty of Basic Science, Islamic Azad University-North

Tehran Branch, Islamic Republic of Iran

Received: 29 January 2009 / Revised: 18 May 2010 / Accepted: 30 August 2010

Abstract

A sequence of Permian rocks crops out in Northwest of Khur in Central Alborz, North of Iran. This sequence consists of the Dorud (Asselian-Sakmarian), Ruteh (Artinskian-Murgabian) and Nesen (Early Djulfian) formations. The Ruteh and Nesen formations in Alborz Range were deposited in a shallow marine environment of the continental margin in the Paleo-Tethys. The Ruteh Formation with a thickness of 221m unconformably overlies the Dorud Formation and consists of fossiliferous limestones. This formation in the studied section can be subdivided into three informal members and overlain disconformably by the Nesen Formation (Early Djulfian). This sequence is disconformably overlain by the Elikah Formation (Scythian-Ladinian). The rich foraminiferal fauna indicates an Artiniskian to Early Djulfian age of the succession that can be established with the Schubertella-Mesoschubertella Assemblage Zone (Artinskian), Dunbarula-Deckerella and Neoendothyra-Pachyphloia Assemblage zones (Murgabian), and Paraglobivalvulina-Ichtyolaria Assemblage Zone (Early Djulfian).

Keywords: Permian; Foraminifera; Biozonation; Khur area; Centeral Alborz

Introduction

Lower to Upper Permian rocks are widely distributed throughout North of Iran (Alborz Zone). They consist mainly of clastic rocks in the lower part and fossiliferous carbonate rocks in the upper part [13]. These rocks have been named as the Dorud, Ruteh and Nesen formations [3, 8, 1]. The main purpose of this research is lithostratigraphy and microbiostratigraphy of the succession based on the foraminiferal contents and to

establish biozones. The research on the Khur area has been carried out by Sieber [20]. Annells et al. [2] prepared geological map of Shakran with scale of 1:100.000, Central Alborz that includes the studied area. For the foraminiferal biostratigraphy, one hundred and twenty four limestone samples were collected from the Ruteh and Nesen formations. The samples were collected at an interval of two meters and one or some times two to four thin sections were prepared.

^{*} Corresponding author, Tel.: +98(912)2250570, Fax: +98(21)22974276, E-mail: me.mahdavi@gmail.com

Lithostratigraphic Description of the Section

Well-defined outcrops of the Lower to Upper Permian rocks lie along the Khur area, northwest of Khur in central Alborz, northern Iran with the following coordinates:

N 36°.03′, E 50°.41′ (Fig. 1). Permian rocks overlie non-conformably the black volcanic rocks Devonian and are covered disconformably by the Elikah Formation that has not shown in the map. The Permian rocks of the Khur area consists of three formations: The Dorud, Ruteh and Nesen formations with Asselian to Early Djulfian age (Fig. 2).

The Dorud Formation

The clastic sediments of the Dorud Formation characterize the Lower Permian rocks of the Alborz Zone. The type section of the Dorud Formation is located in central Alborz near the village of Dorud (North Tehran), where it has a thickness of 180 meters [3]. It overlies nonconformably the Jeirud Formation (Upper Devonian) and consists of red sandstones, shales, conglomerate, fossiliferous limestones and quartzite. This Formation in the Khur area consists of red to purple, thick-bedded sandstones, white quartzite and red shales with Early Permian (Asselian-Sakmarian) age (Fig. 3: c, d, e), which is covered unconformably by the Ruteh Formation. (Fig. 3b).

The Ruteh Formation

The type section of the Ruteh Formation is located in central Alborz near the village of Ruteh (North Tehran), where it has a thickness of 230 meters and consists of dark gray, medium-bedded to massive fossiliferous limestones [3]. In the Khur area, this formation with a thickness of 221 meters unconformably overlies the Dorud Formation and consists of fossiliferous limestones. This Formation in the study section can be subdivided into three informal members as following:

member 1(7.5 m)

Alternating dark gray, thin-bedded limestones to medium-bedded fossiliferous shaly and wavy limestones. The bedding shows N 297° W strike and 36°SW dip (Fig. 3f). This member contains macrofossils such as Bellerophontid, brachiopoda, ostracoda, ichnofossil of the *Zoophycos* and cyanobacteria of the *Tubiphytes obscurus* Maslov. *Tubiphytes* is commonly interpreted as a calcified cyanobacterium [15]. Senowbari-Daryan and Flugel [17] asserted that a combination of non-preserved soft

organism (central tube) and a cyanobacterial envelope is the original interpretation of Maslov regarding *Tubiphytes*. Riding [16] emphasized that the correct name of *Tubiphytes obscurus* is *Shamovella obscura*. The traditional name is consequently used in the articale.

This member also includes the following microfossils (thin sections no. M. KH-1~5): Foraminifera: Climacammina sphaerica Potieskaya, Eotuberitina reitlingerae MikLukho-MakLay, Geinitzina reperta Bykova, Geinitzina uralica Suleimanov, Langella perforata Lange, Mesoschubertella thompsoni Kanuma & Sakagami, Pachyphloia cukurkoyi De Civrieux & Dess., Schubertella transitoria Staff & Wedekind, Tuberitina collosa Reitlinger; Algae: Permocalculus Pseudovermiporella sp., Vermiporella sp., Vermiporella nipponica Endo; Cyanobacteria: Tubiphytes sp., Tubiphytes obscurus Maslov.

Conodont species Sweetognathus whitei Clarck [23], has been obtained from member 1 of the Ruteh Formation that is an index for the Whitei biozone. This confirms an Artinskian age. Another species, Hindeodus sp. and Hindeodus minatus Ellison, has also been recorded in this member.

member 2 (119 m)

Alternating dark gray, medium to thick-bedded and massive limestones with medium-bedded shaly limestones. The bedding shows N 271° W strike and 43° SW dip. (Fig. 3g). This member contains macrofossils similar to member 1 and includes the following microfossils (thin sections no. M. KH-6~47): Foraminifera: Climacammina sphaerica Potieskaya, Climacammina valvulinoides Lange, Codonofusiella nana Erk, , Deckerella composita Reitlinger, Dunbarula mathieui Ciry, Frondinodosaria cf. Pyrula De Civrieux & Dess, Geinitzina chapmani Schubert Var. Longa Suleimanov. Geinitzina postcarbonica Spandel. Geinitzina primitiva Potievskaia, Geinitzina reperta Bykova, Geinitzina cf. taurica De Civrieux & Dess., Geinitzina uralica Suleimanov, Globivalvulina biserialis Cushman, Globivalvulina vonderschmitti Reitlinger, Kahlerina pachytheca Koch. Devide et Ramors, Langella cf. acantha Lange, Langella conica De Civrieux & Dess., Langella cukurkoyi De Civrieux & Dess., Langella ocarina De Civrieux & Dess., Langella perforata Lange, Minojapanella elongata Fujimoto and Kanuma, Nankinella orbicularia Lee., Pachyphloia iranica Bozorgnia, Pachyphloia pedicula Lange, Pseudolangella fraglis De Civrieux & Dess., Tuberitina collosa Reitlinger; Algae: Gymnocodium sp., Gymnocodium bellerophontis Rothpletz, Gymnocodium nodosum Rothpletz, Permocalculus sp., Pseudovermiporella sp., Vermiporella sp., Vermiporella nipponica

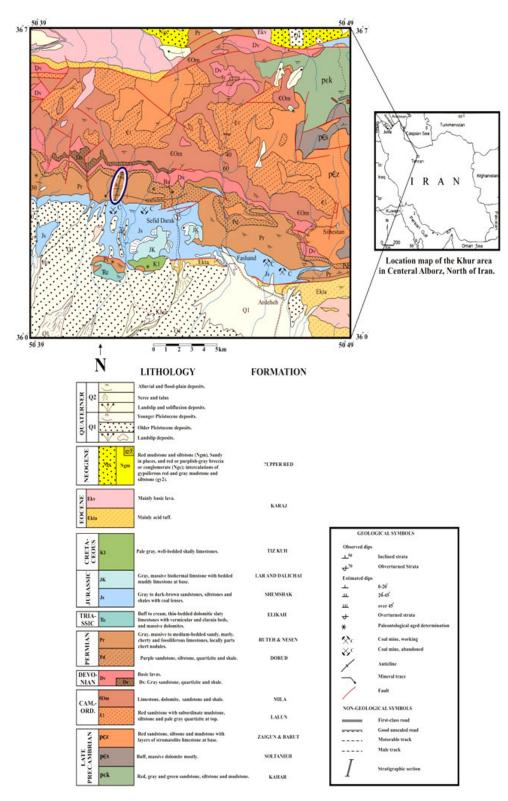


Figure 1. Geological map of the Khur area in Central Alborz, North Iran (Annells et al., 1977).

Figure 2. Lithostratigraphical characteristics and biozones of the Ruteh Formation in northwest of Khur, Central Alborz, North of Iran.

True thickness: 221m



Figure 3. (a) Volcanic rocks of the Jeirud Formation. (b) The contact between Dorud and Ruteh Formations. (c) Sandstone of the Dorud Formation. (d) Quartzite of the Dorud Formation. (e) Shale of the Dorud Formation. (f) Thin to medium-bedded fossilifereous shaly and wavy limestones of the Ruteh Formation (member 1). (g) Alternating medium to thick-bedded and massive limestones of the Ruteh Formation (member 2). (h) Ichnofossil (*Zoophycos*) in limestone of the Ruteh Formation (member 2).

Endo; *Cyanobacteria*: Girvanella permica Pia, Tubiphytes sp., Tubiphytes obscurus Maslov.

member 3 (95 m)

Alternating dark gray, thick-bedded and massive fossiliferous cherty limestones with medium-bedded cherty limestones in the upper part. The bedding shows

S 92° E strike and 44° NE dip (Fig. 4: c, d).

This member includes the following microfossils (thin sections no. M. KH-48~89): Foraminifera: Climacammina sphaerica Potieskaya, Climacammina sp., Cribrogenerina sumatrana Volz, Deckerella composita Reitlinger, Dunbarula mathieui Ciry, Geinitzina chapmani Schubert, Geinitzina postcarbo




Figure 4. (a) Gastropoda in limestone of the Ruteh Formation (member 2). (b) Alternating limestones of Ruteh Formation (member 3). (c) Chert nodules in alternating limestones of the Ruteh Formation (member 3). (d) The contact between Ruteh and Nesen Formations. (e) Alternating medium-bedded limestones of the Nesen Formation. (f) Brachiopoda in the Nesen Formation. (g) The contact between Nesen and Elikah Formations. (h) Vermicular limestones and dolomites of the Elikah Formation.

nica Spandel, Geinitzina reperta Bykova, Globivalvulina biserialis Cushman, Globivalvulina vonderschmitti Reichel, Kahlerina pachytheca Koch. Devide et Ramors, Langella conica De Civrieux & Dess., Langella perforata Lange, Minojapanella elongata Fujimoto and kanuma, Nankinella orbicularia Lee., Neoendothyra broennimanni Bozorgnia, Neoendothyra reicheli Reitlinger, Pachyphloia cukurkoyi De Civrieux

& Dess., Pachyphloia iranica Bozorgnia, Pachyphloia pedicula Lange, Tuberitina collosa Reitlinger; Algae: Gymnocodium sp., Gymnocodium bellerophontis Rothpletz, Gymnocodium nodosum Rothpletz, Permocalculus sp., Pseudovermiporella sp., Vermiporella sp., Vermiporella nippnica Endo; Cyanobacteria: Tubiphytes sp., Tubiphytes obscurus Maslov.

The Nesen Formation

The type section of the Nesen Formation is located in northeast Nesen village (Central Alborz) and has a thickness of 144 meters [8]. This formation consists of black shales (with abundant brachiopods and corals) and dark gray, cherty fossiliferous limestones. The lower as well as the upper boundary of the Nesen Formation is disconformable. The Elikah Formation (Lower to Middle Triassic) disconformably overlies the Ruteh Formation. The Nesen Formation in the studied section consists of dark gray, medium-bedded limestones. These beds show N 320° W strike and 57° SW dip (Fig. 4f).

This Formation includes the following microfossils (thin sections no. M. KH-90~102): Foraminifera: Climacammina sp., Deckerella composita Reitlinger, Ichtyolaria primitiva De Civrieux & Dess, Langella perforata Lange, Nankinella orbicularia Lee., Neoendothyra reicheli Reitlinger, Pachyphloia cukurkoyi De Civrieux & Dess., Pachyphloia iranica Bozorgnia, Pachyphloia pedicula Lange, Paraglobivalvulina mira Reitlinger, Tuberitina collosa Reitlinger; Algae: Gymnocodium sp., Gymnocodium bellerophontis Rothpletz, Gymnocodium nodosum Rothpletz, Mizzia sp., Permocalculus sp., Pseudovermiporella sp., Vermiporella sp., Vermiporella nippnica Endo; Cyanobacteria: Tubiphytes sp., Tubiphytes obscurus Maslov.

The Nesen Formation overlies disconformably the Ruteh Formation and is covered disconformably by the Elikah Formation (Scythian-Ladinian), (Fig. 4g).

List of the foraminifera species in the Ruteh Formation are shown in (Fig. 5) and list of the algae and cyanobacteria species are shown in (Fig. 6).

The Elikah Formation

The Elikah Formation in the study section consists of dark gray, medium-bedded vermicular limestones (with Claria beds) and buff, massive dolomites with Early to Middle Triassic (Scythian-Ladinian) age. (Fig. 4h). The Elikah Formation was deposited on a vast platform along the shelves of Paleo-Tethys and Neo-Tethys. The rather poor fossil content can deduce the age of the Elikah Formation, mainly concentrated in the lower part. Except in the Jolfa area in northwestern Alborz, where the Permo-Triassic boundary is rather continuous [9,21], elsewhere along the Alborz Zone, the Elikah Formation overlies a distinct disconformity Upper Permian or even older strata [18, 19] and may have thickness up to 1000 meters.

Foraminiferal Biozones of the Permian System in the Study Section

Four informal foraminiferal biozones have been established in the study section as the following:

Schubertella-Mesoschubertella Assemblage Zone

This biozone includes member 1 of the Ruteh Formation with a thickness of 7.5 meters. It indicates an Artinskian age and includes foraminifers of the Climacammina sphaerica Potieskaya, Geinitzina uralica Suleimanov, Langella perforata Lange, Mesoschubertella thompsoni Kanuma & Sakagami, Schubertella transitoria Staff & Wedekind.

Dunbarula-Deckerella Assemblage Zone

This biozone includes member 2 of the Ruteh Formation with a thickness of 119 meters. It indicates an Early Murgabian age and includes foraminifers of the Codonofusiella nana Erk, Deckerella sp., Deckerella composita Reitlinger, Dunbarula mathieui Ciry, Geinitzina postcarbonica Spandel, Geinitzina taurica De Civrieux & Dess, Langella acantha Lange, Langella cukurkoyi De Civrieux & Dess, Langella ocarina De Civrieux & Dess.

Neoendothyra-Pachyphloia Assemblage Zone

This biozone includes member 3 of the Ruteh Formation with a thickness of 95 meters. It indicates a Late Murgabian age and includes foraminifera of the Climacammina sp., Climammina valvulinoides Lange, Cribrogenerina sumatrana Volz, Geinitzina chapmani Schubert Var. Longa-Suleimanov, Globivalvulina vonderschmitti Reichel, Kahlerina pachytheca Koch. Devide et Ramors, Langella vensoa Neoendothyra broennimanni Bozorgnia, Neoendothyra reicheli Reitlinger, Pachyphloia cukurkovi De Civrieux & Dess, Pachyphloia iranica Bozorgnia, Pachyphloia pedicula Lange. The Foraminifer assemblage of the Ruteh Formation is similar to the fauna of other outcrops of the Ruteh Formation in the central Alborz [4] and also is similar to an assemblage reported from Afghanistan [5]. Both works indicated an Artinskian-Murgabian age for the foraminifer assemblages of those areas.

Paraglobivalvulina-Ichtyolaria Assemblage Zone

This biozone include of the Nesen Formation with a thickness of 13 meters. It indicates an Early Djulfian age and includes frominifers of the *Climacammina*

Stage	Formation	Assemblage Zone	Sample no.	4gathammina sp.	Agathammina pusilla	Baisalina sp.	Climacammina sp.	Climacammina major	Climacammina cf. moelleri	Climacammina valvulinoides	Codonofusiella sp.	Codonofusiella paradoxica	Cribrogenerina sp.	Cribrogenerina sumatrana	Deckerella sp.	Deckerella composita	Dunbarula sp.	Dunbarula mathieui	Dunbarula cf. nana	Endothyra sp.	Eotuberitina sp.	Eotuberitina reitlingerae	Geinitzina sp.	Geinitzina chapmani	Geinitzina postcarbonica	Geinitzina primitiva	Geinitzina reperta	Geinitzina taurica	Geinitzina uralica	Globivalvulina sp.	Globivalvulina vonderschmitti	Hemigordius sp.	Hemigordius ovatus	Ichtyolaria primitiva	Kahlerina sp.	Kahlerina pachyteca
Early Djulfian	Nesen	Paraglobivalvulina- Ichtyolaria	M.EH-102 M.EH-101 M.EH-100 M.EH-100 M.EH-100 M.EH-99 M.EH-97 M.EH-95 M.EH-94 M.EH-91 M.EH-91 M.EH-91 M.EH-91 M.EH-91 M.EH-91 M.EH-91 M.EH-91 M.EH-91 M.EH-91 M.EH-91 M.EH-91 M.EH-91 M.EH-91 M.EH-91 M.EH-91 M.EH-91 M.EH-91		48	Ва	• • • • • • • • • • • • • • • • • • • •	CII	• • · ·	·	00	Co	(A)	•		De	n _Q	Du	nO	En	Eo	Eo	99 ee	99	• Ge	99 ee	•	99 ee	- Oe	• • • • • • • •	OII OII	• • • • He	• • He	• • • Ich	Ka	Ka
Upper Murgabian		Neoendothyra-Pachyphloia	M E11.89 M E11.88 M E11.87 M E11.88 M E11.87 M E11.80 M E11.81 M E11.82 M E11.83 M E	•			•			•	•	-			•			-		•	•		•	•				•	•	• • • • • • • • • • • • • • • • • • • •	•	•	•			
	E	N.	MEH-S8 MEH-S6 MEH-S6 MEH-S6 MEH-S1 MEH-S1 MEH-S1 MEH-S1 MEH-S1 MEH-S2 MEH-S2 MEH-S3 MEH-S4 ME				•	•			•		•	•	•	•	•	•			•		•••••••••••	•	•		•	•		•	-	•	•		•	•
Lower Murgabian	U	unbarula-Deckerella	MEHAS MEHAS				•									•••••	••••	•		•			•							•		•				
Lov	R	Dunba	MEH-23 MEH-27 MEH-29 MEH-19 MEH-18	:												•			•				•		•		•		•	•						
Artinskian	1	Schubertella - Mesoschubertella	M.KH-5 M.KH-4 M.KH-3 M.KH-2 M.KH-1	•	•															•		•	•		•		•			•						

Figure 5. List of foraminifera species of the Ruteh and Nesen formations in Khur area, Central Alborz, North of Iran.

Name				_																					_			_							_	_	
Purpara Lower Nurgabian													mi				ini																				
Purpara Lower Nurgabian			ne	١									npsc	a			man			ini	la		ņ			7		ra					ia				
Purpara Lower Nurgabian		티	20	00				_				sb.	hon	igal			mi	in.	eli	avk	seta		rko	D.	ula	iger		ı mi	apei		_		tori				
Purpara Lower Nurgabian	age	ati	age	e		hа	2	koy	ומ	rata	a		lla	elor		sb.	broe	rac	eich	nalj	ymy	d.	uku	anic	dic	June.	s s	dine	f. ye	ď.	ds z	o.	ansi				osa
Purpara Lower Nurgabian	St	틸	죝	Ë	ď.	ant	mic	ikur	ari	refor	osus	erte	erte	ella	sb.	ra	n.a	ra l	rar	naı	nas	a s	ac	air	ap	a sc	aric	ahr	20 0	s s	aric	a s	atr		sb.	sb.	Hoo
Purpara Lower Nurgabian		E	sser	Sa	a s	aa	acc	a cı	000	ape	ave	hub	hub	Dan	ella	otho	oth	oth	do	eriti	eriti	hloi	hloi	hloi	hloi	hloi	xtul	phiv	uli	lisci	xqos	rtell	rtell	2 8	xis	ina	ina
Purpara Lower Nurgabian			Ž		Bell	Bell	Bell	Bell	llag	Bell	Bell	OSC	OSC	ojaj	kine	end	end	end	end	npe	tube	hyp	hyp	hyp	day	day	ore	agle	afus	nod	tonc	npei	uper	<i>jelle</i>	ata	erit	erit
Purpara Lower Nurgabian					Lan	Lan	Lan	Lan	Lan	Lan	Lan	Mes	Mes	Min	Nan	Neo	Neo	Neo	Neo	Neo	Neo	Pac	Pac	Pac	Pac	Pac	Pak	Par	Par	Peri	Pro	Sch	Sch	Staf	Tetr	Tub	Tub
Part Lower Murgabilian Part P	u	П		MKH-102	:					:												:		÷	÷		÷	•			÷					÷	÷
B	ïä		ina		•		٠			:	=				Ė		=		_			•	•	•	•	=	•		=						=	•	
B	₹	=	ria	MKH-99 MKH-98	÷			Н	•	:					٠							:		•			_				•			•		•	·
B	٦	se	iva	MKH-97 MKH-96																																	÷
B	3	ž	dob cho	MKIL95 MKH-94						:					٠		•		٠					•	•									÷		•	•
B	ar		rag	MKH-93						:																		•									
B	\mathbf{E}		P	MKH-91	:					:																	÷									- 8	:
B				MKH-89 MKH-88	•					:	- 3					•					97	:	•	•	:		:									-	:
Name				MKH-87a MKH-87	:					:					•	•						:					•		8					•			•
Name Color Multiplies Color				MKH-86	÷										٠																			•			
Name					÷					÷																								•			•
Dumparalle					:					:							•		•			÷	•		÷		•										
Date			=	MKH-81 MKH-80	•		•			•						•									:						•					•	:
Date			oi	MKH-79 MKH-78																					:									:			:
Control Cont		H	h	MKII-76	:					:													:	•												:	:
Control Cont	an		VP	MKH-75 MKH-74						:																											_
Control Cont	Ē		4.		:					:					•	•	:						:		:						÷						•
Control Cont	g		ď	MKH-72 MKH-71	:			•		:						:								•	:									•		•	
Control Cont	Ξ		1	MKH-70 MKH-69a						:													•		:									•			·
Control Cont	Σ		ra													•						•														·	Ė
Control Cont	er		Ţ,	MKH-67 MKH-66	:					÷																											
Control Cont	Б		10	MKH-64						÷												÷					·									•	Ė
Control Cont	D		na	MKH62a						·					Ė																			÷			
Control Cont			96	MKH-61	0.0					•						•				•			_											•			÷
Control Cont			Ve		÷		•	•		÷													Ė													÷	•
Dumbarula Deckerella		-	K,	MKH-57	÷					÷						_	=		•				٠		_				_					÷	•	÷	Ė
Dumparalar Tower Murgapian				MKH-55	:	:				:				=	•		_		_				٠		÷		:							٠			
Continue				MKH-53						:																										:	:
Cover Murgablian Cover Murga							•		Н					=												=	:		•					•		:	:
Convergence				MKH-49			•			:				•	٠								٠	•							•					•	_
Participation Lower Mungapian Lower Mungap		1			:																	:			÷									÷			:
Participation Lower Mungapian Lower Mungap				MKH46 MKH45	÷					÷						÷						÷												÷		÷	÷
Participation Lower Mungapian Lower Mungap				MKH43						÷																										÷	÷
Participation Lower Mungapian Lower Mungap				MKH41			٠										•																	•		:	÷
Tower Mungabian Tower Mung					÷					÷												•	_		•		_								_	÷	
Participan Par		ы		MKH-37		·				÷						_						÷	÷	_	÷		Ė			•					Ė	÷	÷
Panet Murgapian Power Murg				MKH35						:					•						_				_			- 12						•			
Panet Murgapian Power Murg				MKHAR	:					:							_																				•
Panet Murgablan Panet Murg					•					:																											
Tower Municalian Tower Munic			la		:				F					F			=										=	=							=	:	•
MAKING	=		jə.	MKH-32e MKH-32e	:					:																										•	:
MAKING	jia		ē	MKH-326	:			:		:				=			-		_					_				-							_		:
MAKING	gal		2							:	E									E				Ε			Ε	∃	Ξ	Ε		E	E	E	Θ		
MAKING	ILE		De							:																	Ξ	Ξ			Ξ	Ξ	Ε	Ε	Ξ	:	
MAKING	ž		4-		:					:	E																	=				Ε	Е	\equiv		:	:
MAKING	L	ادا	n	MKH-26	:					:															•												
MAKING	we		ar	MKH25 MKH24							Ē						Ē								•		٠			Ĭ	Ē		Ē		Ĭ	٠	Ŀ
MAKING	3		91				É		É		Ē		É	Ē																							:
MAKING	-		m		•					:												•			•		•									•	
Nation N			D	MKH-19 MKH-18a	:					:												:	•				•										
National Property Nati				MKH-IR MKH-I7	:											•	•					•			•									•		÷	
Authorstand				MKH-16 MKH-18	:					÷																										÷	Ė
MATINA					÷		Ė	•																	\equiv					•						÷	÷
MATINA				MKH-12 MKH-11	_					:																										÷	
MATINA				MKH-10	÷					÷																								٠		÷	Ė
MATINA M		اہا		MKH-8h	÷					÷																										•	÷
Action Constitution Constituti		4		MKH-8								_																				÷		٠		,	
MALIBY MADE				MKII-fo	:		٠			·																										÷	Ė
Acting the property								П	П	·		r			П										П	\dashv	П										:
Artinskii Schubertel WESSCHELE	5		rtella																						П		П						_	П	\Box		
Weeker Artist Control of the Control	nskia		rrteli										_														\vdash						_		\vdash		
	Artin		hube						\vdash	_			Ė		Н				Н						Н		Н						_	Н	Н		\vdash
	~	ıl	Sc	MKH-I						Ė															\vdash												

Figure 5. Continued.

Stage	Formation	Assemblage Zone	Sample no.	Diplopora permica	Girvanella permica	Gymnocodium sp.	Gymnocodium bellerophontis	Gymnocodium nodosum	Mizzia sp.	Permocalculus sp.	Pseudovermiporella sp.	Pseudovermiporella nipponica	Tubiphytes sp.	Tubiphytes obscurus	Vermiporella sp.	Vermiporella nipponica
Early Djulfian	Nesen	Paraglobivalvulina- Ichtyolaria	MKH-102 MKH-100a MKH-100a MKH-100 MKH-99 MKH-99 MKH-97 MKH-96 MKH-94 MKH-93 MKH-93 MKH-93 MKH-93 MKH-93 MKH-93 MKH-94 MKH-93 MKH-94 MKH-91 MKH-91	•		•	•	•	•	•	•	•	•	•	•	•
Upper Murgabian	E	Neoendothyra-Pachyphloia	MELEON ME	•		•	•	•		•		•		•	•	
m	Т	rella	M KH-67 M KH-65 M KH-65 M KH-65 M KH-65 M KH-63 M KH-6	•				•					•	•	•	•
Lower Murgabian	Ω	Dunbarula-Deckerella	M KH23 20:			•				•	•				•	
Artinskian	В	Schubertella - Mesoschubertella	M KH-13 M KH-10 M KH-10 M KH-10 M KH-10 M KH-8 M KH-8a M KH-8a M KH-8a M KH-8a M KH-5 M KH-5 M KH-5 M KH-5	•		•				•	•	•	•	•	•	•

Figure 6. List of algae and cyanobacteria species of the Ruteh and Nesen formations in Khur area, Central Alborz, North of Iran.

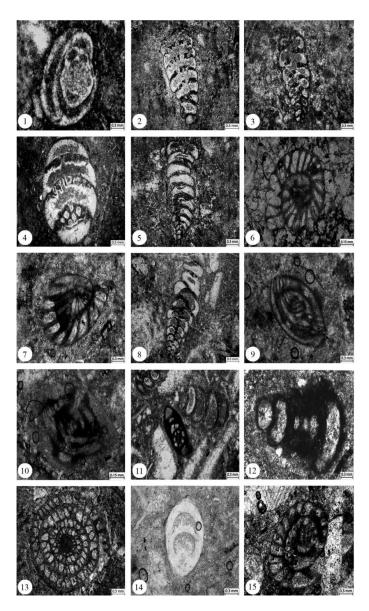


Plate 1.

Figure 1. Hemigordius sp. GEINITZ, thin section no. M. KH-1.
Figure 2. Climacammina major REITLINGER, thin section no. M. KH-53.
Figure 3. Deckerella composita REITLINGER, thin section no. M. KH-4.
Figure 4. Cribrogenerina sp., thin section no. M. KH-1.
Figure 5. Climacammina valvulinoides LANGE, thin section no. M. KH-36.
Figure 6. Codonofusiella sp., thin section no. M. KH-20.
Figure 7. Codonofusiella sp., thin section no. M. KH-2.

Figure 8. Deckerella composita REITLINGER, thin section no. M. KH-18.
Figure 9. Schubertella transitoria STAFF & WEDEKIND, thin section no. M. KH-3.
Figure 10. Mesoshubertella thompsoni KANUMA & SAKAGAMI, thin section no. M. KH-2.
Figure 11. Neoendothyra broennimanni REITLINGER, thin section no. M. KH-18.
Figure 12. Neoendothyra reicheli BOZORGNIA, thin section no. M. KH-78.
Figure 13. Parafusulina yabei HAZAWA, thin section no. M. KH-20.
Figure 14. Langella perforata LANGE, thin section no. M. KH-32.
Figure 15. Codonofusiella sp., thin section no. M. KH-2.

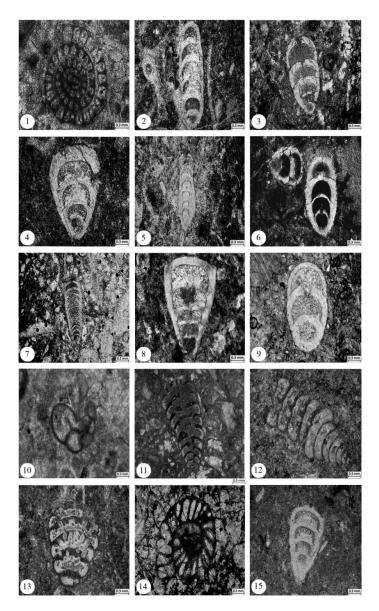


Plate 2.

Figure 1. Dunbarula mathieui CIRY, thin section no. M. KH-14.
Figure 2. Langella acantha LANGE, thin section no. M. KH-55.
Figure 3. Langella perforata LANGE, thin section no. M. KH-8.
Figure 4. Langella conica DE CIVRIEUX & DESS, thin section no. M. KH-15.
Figure 5. Langella ocarina DE CIVRIEUX & DESS, thin section no. M. KH-34.
Figure 6. Langella perforata LANGE, thin section no. M. KH-22.
Figure 7. Pachyphloia sp., thin section no. M. KH-38.

Figure 8. *Geinitzina uralica* SCHUBERT var. Longa - SULEIMANOV, thin section no. M. KH-32d. Figure 9. *Langella perforata* LANGE, thin section no. M. KH-87. Figure 10. *Globivalvulina Vonderschmitti* REITLINGER, thin section no. M. KH-20.

Figure 11. Climacammina valvulinoides LANGE, thin section no. M. KH-20. Figure 12. Deckerella composita REITLINGER, thin section no. M. KH-32g. Figure 13. Cribrogenerina sp., thin section no. M. KH-37.

Figure 14. Codonofusiella cf. nana ERK, thin section no. M. KH-2.

Figure 15. Langella perforata LANGE, thin section no. M. KH-56.

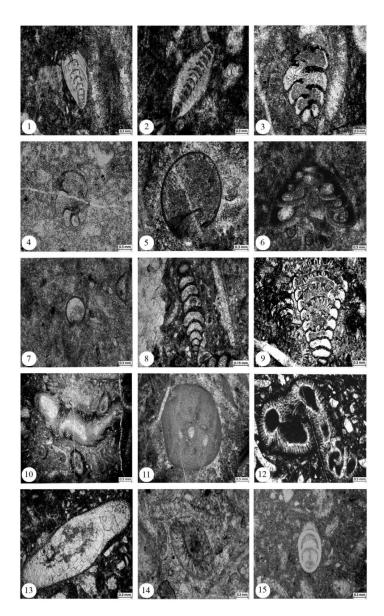


Plate 3.

Figure 1. Pachyphloia pedicula LANGE, thin section no. M. KH-98.

Figure 2. Pachyphloia cukurkoyi DE CIVRIEUX & DESS, thin section no. M. KH-22.

Figure 3. Paleotextularia sp., thin section no. M. KH-52.

Figure 4. Globivalvulina sp., thin section no. M. KH-99.

Figure 5. Paraglobivalvuina mira REITLINGER, thin section no. M. KH-90.

Figure 6. Tetrataxis planolocula DE CIVRIEUX & DESS, thin section no. M. KH-38.

Figure 7. Neotuberitina maljavkini MIKHAILOV, thin section no. M. KH-20.

Figure 8. Deckerella cf. composita REITLINGER, thin section no. M. KH-25.

Figure 9. Cribrogenerina sumatrana VOLZ, thin section no. M. KH-99.

Figure 10. Pseudovermiporella nipponica ENDO, thin section no. M. KH-71

Figure 11. Tubiphytes obscurus MASLOV, thin section no. M. KH-94.

Figure 12. Vermiporella nipponica ENDO, thin section no. M. KH-54.

Figure 13. Gymnocodium bellerophontis ROTHPLETZ, thin section no. M. KH-65.

Figure 14. Codonofusiella sp., thin section no. M. KH-60.

moelleri Reitlinger, Cribrogenerina sumatrana Volz, Ichtyolaria primitiva De Civrieux & Dess., Pachyphloia Schwageri De Civrieux & Dess., Paraglobivalvulina mira Reitlinger.

Results and Disscussion

The Permian sequence in the Khur area consists of three formations in the studied section: The Dorud, Ruteh and Nesen formations. The Ruteh Formation in the study section consists mainly of fossiliferous limestones that were deposited in marine shallow environment. The Ruteh Formation with a thickness of 221 meters can be subdivided into three informal members. In the Present study, three foraminiferal biozones were differentiated for the Ruteh Formation these include: Schubertella-Mesoschubertella Assemblage Zone (Artinskian), Dunbarula-Deckerella and Neoendothyra-Pachyphloia Assemblage zones (Murgabian). The Ruteh Formation is equivalent to the Surmaq Formation in the Abadeh (Central Iran) and Jolfa (northwestern Iran) regions, middle part of the Jamal Formation in the Shotori Range, Tabas area (eastern Iran) and the lower part of the Dalan Formation in the Zagros Range, Southwestern Iran. Comparing the studied section with those of equivalent sediments in western and eastern parts of Alborz shows that the Permian sediments decrease in thickness from west to eastern Alborz.

Acknowledgements

The authors wish to thank Dr. E. Ghasemi-Nejad, Department of Geology, Faculty of Science, University of Tehran, for reading the manuscript and making useful comments and Dr. M. R. Majidifard at the Geology Survey of Iran for his comments.

References

- 1. Aghanabati S. A., Geology of Iran. *Geol. Surv. Iran*, 586 p. (2004), (in Persian).
- Annells R. N., Arthurton R. S., Bazley R. A. and Davies R. G. Hamedi, M. A. R., and Rahimzadeh F., Geological map of Shakran (scale of 1:100.000), *Geol. Surv. Iran*, sheet No. 6162 (1977).
- Assereto R., The Paleozoic formations in Central Elburz (Iran)-(Preliminary note), *Riv. Ital. Paleont. Strat.*, 69(4), pp. 503-543 (1963).
- Bozorgnia F., Paleozic foraminiferal Biostratigraphy of Central and East Alborz Mountains, N.I.O.C. Geological labratories, Rep. NO. 4 (1973).
- Delapparent A. & Lys M., Etude du Permian et esquisse geologique de la region khwahan (province du Badakhchan, Afganistan septentrional). Bull. Soc. Geol.

- Belgique, 74, pp. 57-88 (1972).
- Flugle E., Microfacies of carbonate rocks (Analysis, Interpretation and Application). Springer-Verlag, Berlin, 976 p. (2004).
- 7. Ghasemi-Nejad E., Biostratigraphy and Depositional History of the Paleozoic Deposits in the South of Central Alborz Basin, Based on Foraminifera, Iranian Int. J. Sci. **3**(1), pp. 93-114 (2002).
- 8. Glaus M., Trias und oberperm in Zentralen Elburz (Persien); Eclig. Geol. Relv, **57**(2), pp. 497-508 (1964).
- Golshani F., Partoazar H., and Seyed-Emami K., Permian-Triassic Boundary in Iran (1986).
- Iranian-Japanese Research Group, The Permian and the Lower Triassic System in Abadeh Region, Central Iran. Mem. Fac. Sci. KyotoUniv. Ser.Geol. Min., 47(2), pp. 61-133 (1981).
- 11. Maslov V. P., Iskopaemye izvestkovye vodorosli USSR {Fossil calcareous algae of the USSr}: Akademiya Nauk USSR, Trudy Instituta Geologicheskii Nauk {Transactions of the academy of Sciences, USSR Geological Institute}, 160, 301 (1956), (in Russian).
- Mokhtarpour H. A., Sedimentary petrology and depositional environments of the Lower Permian (Dorud Formation) clastic rocks in the Abadeh Region. *Scientific* quarterly journal of Geosciences, Geol. Surv. Iran, 6(25), pp. 72-91 (1997a).
- Mokhtarpour H. A., Petrology, Sedimentary environments and sequences of the Permian rocks in the Alborz Region, North Iran, Ph. D. Thesis, *Islamic Azad University Sciences and Research* (1997b).
- 14. Partoazar H., Permian deposits In Iran. *Geol. Surv. Iran*, Pub. (in Persion), No. **22** (1995).
- Riding R., Calcified cyanobacteria, in Riding, R., ed, calcareous Algae and stromatolites Berlin, Springer -Verlag, pp. 55-87 (1991).
- Riding R., shamovella obscura: the correct name for Tubiphytes obscuras (Fossil). Taxon, 42: pp. 71-73 (1993).
- Senowbari-Daryan B. and Flugel E., *Tubiphytes* Maslov, enigmatic fossil: classification, fossil record and significance through time. Part 1: Discussion of Late Paleozoic material, in Barattolo, F., ed., Studies on Fossil Benthic Algae. *Societa Palaeontologica Italiana Bolletino*, Special 1, pp. 353-382.
- 18. Seyed-Emami K., A summary of the Triassic in Iran, *Geol. Surv.* Iran, Report No. **20**, pp. 41-53 (1971).
- Seyed-Emami K., Triassic in Iran, Facies, 48, pp. 91-106 (2003).
- Siber N., Zur geologie des Gebietes Sudlich des Taleghan-Tales Zentral Elburz Iran, univ. Europeennes, pp. 41-52 (1970).
- Stepanov D. L., Golshani F. and Stocklin j., Upper Permian and Permian-Triassic boyndary in North Iran, Geol. Surv. Iran (1969).
- 22. Vaziri S. H., Yao A. and Kuwahara K., Lithofacies and microbiofacies (foraminifers and radiolarians) of the Permian Sequence in the Shalamzar area, Central Alborz, North Iran, *Journal of Geosciences, Osaka City University*, 48, pp. 39-96 (2005).
- Wang C. Y., Scott M. R., Clark D., The Sweetognathus Complex in the Permian of China: Implication for evolution and Homeomorphism, *Journal of Palaeon-tology*, 61, No. 5, pp. 1047-1057 (1987).